International Journal of Research Studies in Agricultural Sciences (IJRSAS) Volume 1, Issue 3, July 2015, PP 17-20 ISSN 2454-6224 www.arcjournals.org

Land Capability Classification using Geographical Information System in Guang Watershed, Highlands of Ethiopia

Gizachew Ayalew

Faculty of Agriculture and Environmental Sciences Debre Tabor University, Debre Tabor, Ethiopia gizachewayalew75@yahoo.com

Abstract: The main objective of this study was to spatially classify lands of Guang watershed, Ethiopia based on their capability for sustainable use by USDA criteria. Land use land cover was determined from LANDSAT satellite image by applying supervised classification method in ENVI 5.0 software. Digital Elevation Model (DEM) data of 30 m resolution was used to derive slope. "Spatial Analyst Tool Extract by Mask" in GIS environment was used to obtain soil depth and soil texture map of the watershed from Amhara regional digital soil map. Intersect overlay analysis method was applied to obtain the spatial and attribute information of all the input parameters using Geographical Information System (GIS) 10.1 soft ware. The study demonstrates that GIS provide advantage to analyze multi-layer of data spatially and classify land based on its capability. The study revealed that 1,540 ha (61.6%), 442.25 ha (17.69%) and 518 ha (20.52%) of the watershed was categorized in the range of land classes I to IV, V to VII and VIII, respectively. It was observed that present land use land cover was not as per the capability of the land.

Keywords: capability, GIS, Guang watershed, highlands, Ethiopia.

1. Introduction

Natural resources should be managed in a sustainable manner so that the changes proposed to meet the needs of development are brought without diminishing the potential for their future use (Kanwar, 1994). It has been essential in a country like Ethiopia where majority of the population depends on agriculture. The increase in the number of people makes a pressure rate on land resources inevitable that causes an impact on the land degradation and environmental pollution.

United State Department of Agriculture (1973) guidelines have been applied to determine land capability with eight classes designated with Roman number I to VIII.

The criteria for placing an area in a particular class involve the landscape location, slope, depth; texture and land use/land cover. The final aim of LCC is to predict the agricultural capability of the land development units in function of the land resources (Sys *et al*, 1991). Agriculture is the mainstay of the Ethiopia's economy where its production is highly dependent on natural resources (Akililu and Graaff, 2007). However, land degradation is a major cause of poverty in country and the farming populations have experienced a decline in real income due to demographic, economic, social, and environmental changes (Mitiku *et al*, 2002).

Sustainable land management is inevitable to minimizing land degradation, rehabilitating degraded areas and ensuring the optimal use of land resources for the benefit of present and future generations (FAO, 1998, 2008). Despite the aggravation of land degradation and its consequences in the country in general and the study watershed in particular, there have been few studies to classify lands based on their capability at watershed level. Therefore, this study was initiated to spatially classify lands of Guang watershed based on their capability for sustainable use.

2. MATERIALS AND METHODS

2.1. Description of the Watershed

Guang watershed is located in Amhara National Regional State at 597 km northwestern of Addis Ababa, Ethiopia. The watershed lies within $11^{0}35'59''$ to $13^{0}49'12''$ latitude and $35^{0}09'45''$ to $37^{0}46'42''$ longitude (Figure 1) in an area of 25000 ha. Agro-ecologically, 51% and 49% of the

©ARC Page 17

watershed is found to be warm and hot zones, respectively. Rainfall is ranging from 720 to 1253.2 mm and temperature extends from 12.8 to 30.15^{0}_{C} in the watershed. Altitude is ranging from 511 to 3,043 m.a.s.l. (DSA and SCI, 2006).

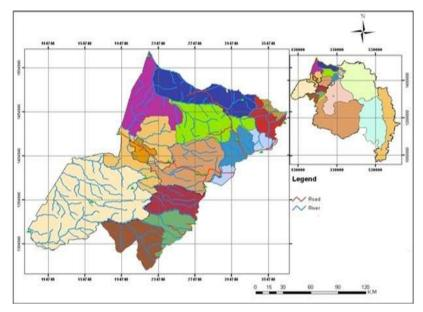


Fig1. Location map of study watershed

2.2. Methods

Land use land cover was determined from LANDSAT satellite image by applying supervised classification method in ENVI 5.0 software. The 30 m spatial resolution DEM (digital elevation model) was used to generate slope by using "Spatial Analyst Tool Surface Slope" in ArcGIS environment. "Spatial Analyst Tool Extract by Mask" in GIS environment was used to obtain soil depth and soil texture map of the study watershed from Amhara regional digital soil map at 1:50, 000 scale developed by DSA and SCI (2006). Finally, "Tools Overlay Intersect" in GIS environment was used to map LCC using USDA (1973) LCC method in ArcGIS at scale of 1:25,000. Selected GPS were used to validate the results.

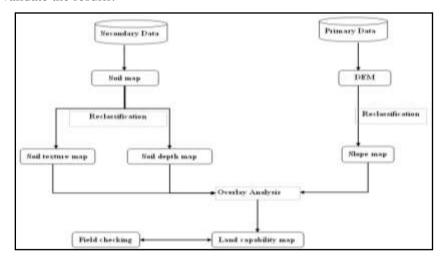


Fig2. Land capability classification (LCC) method performed in GIS environment

3. RESULTS AND DISCUSSION

LCC I to III occupied 185.5 ha (7.42%) of the watershed can be termed as the land suitable for agriculture. This study indicated 4.78% of the total area falls in LCC I. The soils in LCC I do not have limitations that restrict their use and suitable for a wide range of crops. The soils are deep and the land is flat to gently sloping. Their texture indicates that they have a higher water-holding capacity. LCC II occupied 3 ha of land accounted 0.12% of the watershed. Soils in LCC II have limitations that require moderate conservation practices. LCC III class consists of 63 ha (2.52%) (Figure 3 and Table 1). Soils in LCC III have combinations of limitations that require special conservation practices. The

soils conditions of land capability class IV can be used for cultivation and need conservation measures. LCC V occupied only 72.5 ha (2.9%) of the study watershed. LCC VI covered about 14.34% and their soils have limitations that restrict their use other than grazing. LCC VII covered about 11.25 ha (0.45%) and their soils have very severe limitations which restrict their use to grazing.

LCC VIII occupied 518 ha (20.72%) The soils in LCC VIII should not be used for commercial plantation. Their use should be restricted to recreation purpose. In general, LCC IV to class VIII can be grouped under the group of land not suitable for agriculture. However, the dominant area (1354.5 ha, 54.18%) of the watershed is being cultivated (Figure 3 and Table 1).

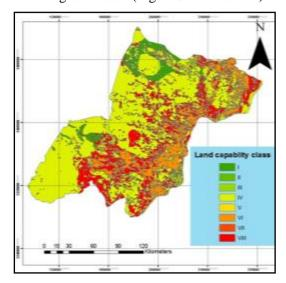


Fig3. Land capability map of the study watershed.

Table1. Land capability class, land cover and its area

No.	Land capability class	Land cover	Area (ha)	Area (%)
1	I	Cultivation	119.5	4.78
2	II	Cultivation	3	0.12
3	III	Cultivation	63	2.52
Sub-total			185.5	7.42
4	IV	Cultivation	1354.5	54.18
Sub-total			1540	61.6
5	V	Grass land	72.5	2.9
6	VI	Grass land	358.5	14.34
7	VII	Grass land	11.25	0.45
Sub-total			442.25	17.69
8	VIII	Forest	518	20.72

4. CONCLUSIONS

The study demonstrates that GIS provide great advantage to analyze multi-layer of data spatially and classify land based on its capability. The LCC procedure described would be instrumental to identify land capability classes for decision-making process. Land capability classes ranging I to III are suitable for a wide range of uses. However, they require some soil conservation actions. Classes IV and VI are most susceptible to land degradation. Hence, the land use pattern need to be modified according to identified land capability classes to conserve and sustainably use of the land resources of the watershed.

REFERENCES

- [1] Akililu A. and Graaff De J.2007. Determinants of adoption and continued use of stone terraces for soil and water conservation in an Ethiopian highland watershed. Ecological Economics. 61:294-302.
- [2] Development Studies Associates (DSA) & Shawel Consult International (SCI).2006. Potential Survey, Identification of Opportunities and Preparations of Projects Profiles and Feasibility Studies. Addis Ababa, Ethiopia.

- [3] FAO.1998. World reference base for soil resources. Rome, pp. 88.
- [4] FAO.2008. Feeding the World Sustainable Management of Natural Resources Fact sheets. Rome.
- [5] Kanwar J.S. 1994. In Management of Land and water resources for land and water for sustainable agriculture and environment. Diamond jubilee symp. Indian Soc. Soil Science, New Delhi, pp. 1-10.
- [6] Mitiku H. Kjell E., Tor-Gunnar V. and Yibabe T.2002. Soil conservation in Tigray, Ethiopia, Noragric Report No. 5.
- [7] Sys C., E. van Ranst and J. Debaveye.1991. Land evaluation. Part II. Principles in land evaluation and crop production calculations. International training centre for post-graduate soil scientists, University Ghent.
- [8] United States Department of Agriculture (USDA).1973.Soil Conservation Service, Land Capability Classification, Agriculture Handbook No. 210.

AUTHOR'S BIOGRAPHY



Gizachew Ayalew, is an Ethiopian born in Dembia District, Ethiopia on the 8th October 1979. I hold a degree of masters in Land Resource Management obtained in the year 2013 from Bahir Dar University, Ethiopia. I also hold a Bachelors degree in Plant sciences obtained in 2004 from Hawassa University Ethiopia. Currently, I am working as a lecturer in Faculty of Agriculture and Environmental Sciences, Debre Tabor University, Ethiopia. Selected articles published in peer reviewed journals I have so far are listed below: