International Journal of Research in Geography (IJRG) Volume 2, Issue 2, 2016, PP 48-56 ISSN 2454-8685 (Online) http://dx.doi.org/10.20431/2454-8685.0202005 www.arcjournals.org

# Dwarekeshwar River Basin and Anthropogenic Intervention as Sand Mines

# Dr. Malavika Sinha

Assistant Professor, Department of Geography Jogamaya Devi College, Kol.26, West Bengal malavikasinha123@gmail.com

**Abstract:** The river is an open system. The river Dwarekeshwar holds spatial geological records from Silurian to recent era. But in a last decade, a few anthropogenic interventions in river bed have changed its original attributes. The river Dwarekeshwar has crossed a long path through geological time scale but no remnants of significant palaeo anthropogenic intervention has observed in its catchment. In very recent, a few sand mining sites of river bed and brick kilns in the river bank area have developed with and without legal approval. The planners never discord the ever increasing demand of sand and kilns through time. These indiscriminate anthropogenic interventions of river bed not only violate the river sustainability but the ultimate costs of those activities reflect in irregularities in Dwarekeshwar river system. The consideration of indiscriminate sand mining from Dwarekeshwar bed in the light of 'limit of Growth Concept', the whole riparian system will be collapsed in near future.

Keywords: sand mining, brick kilns in river bank, riparian system, Dwarekeshwar river Basin

# **1. INTRODUCTION**

The river is an open system. The life circle (in spatial context) of a river has integral association with hydrological circle and landform configuration (Grade.R 1996). A river links both ecological time and geographical space. The river Dwarekeshwar holds a long geological record since Silurian to recent era. But in a last decade a few anthropogenic interventions (sand mining from channel bed and brick kilns of river bank) has been changing the original attributes of surface runoff. The river Dwarekeshwar has crossed a long path through geological time but no remnants of significant palaeo anthropogenic intervention were observed in its catchment. In last two decades, the uneven growth of sand mining sites and brick kilns in the river bank with and without legal approval have become very common facts.

# **2. OBJECTIVE**

The basic aim of this study is to identify the sand mining sites of upper catchment and also identify brick kiln sites of the bank of river Dwarekeshwar. This paper covers the recent attributes of channel pattern and riparian conditions of Dwarekeshwar basin zone as the immediate effect of sand withdrawal activities.

## **3.** Methodology

The basic method is empirical and based on intensive field survey. The survey has divided in to two part; post monsoon survey and pre monsoon survey. The location sites of sand withdrawal have been identified. A few simple calculations have been applied to get clear idea about the channel pattern. The impact sites of riparian zones by sand mining activities have been identified by the using of Global Positioning System and those sites are plotted in maps. The information about impact of removal of riparian vegetation has been gathered by intensive survey during the months of September 2014 to 2015 October. On the basis of topographical sheets (73M, 73N, R.F.1:250,000) of Survey of India a few geo information (such as average slope, surface elevation) have been collected. The water turbidity (upto 10cm depth) samples have been collected in post monsoon (month of July) from more than ten sites near the Bankura II Block (DistrictBankura, West Bengal). The available fish types in river water (only includes fish which comes naturally in river water) has minutely observed during the year 2014 to 2015 (pre and post monsoon period).

The riparian faunal information has collected by the perception study and for that purpose an intensive survey has been conducted. On this survey, the perception of senior citizen and who are the resident of that land since at least forty years have been included.

## 4. STUDY AREA

The Dwarekeshwar (Table 1) is a major river in the western part of West Bengal. It originates from Tilaboni hill (geographical extension 86°31'E to 87°02'E and 22°42'30''N to 23°31'N) in Purulia

District. It covers part of Purulia, Bankura, Midnapore (West) and Hooghli districts of West Bengal (Fig 1). The river Silai meets to the river Dwarekeshwar near Ghatal (West Midnapore) and this combine confluence is known as Rupnarayan. The river Dwarekeshwar originates from the area which has a chronic drought history with very scanty of rainfall and it flows through the area which has chronic flood history (Sinha.M, 2008).

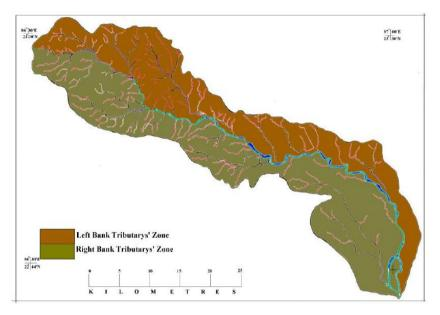


Figure1. Dwarekeshwar river basin

Length of Main Stream	200.2 km		
Origin	86°31'Eto87°02'Eand 22°42'30''N to 23°31'N)		
Catchment Area	4000.5 Km <sup>2</sup>		
Geographical Location	Tropical Region (dominat	ed by MonsoonClimate )	
Main Tributaries	Gandeshwari, Joypada, K	anshachora, Indus Nala, Arakasha	
Total Population	30,74,568 (2011 Census)		
Town and Cities in its bank	Bankura District HeadQ	uater, Bishnupur Sub Division of	
	Bankura District, Aramb	ough Sub Division of Hooghly Disrict,	
	Ghatal Sub division of Ea	st Midnapore District	
Minerals Available	Muscovite (white mica) K	$AI_2AISi_3O_{10}(OH)_2$	
	Biotite (Black mica) K(Mg, Fe) <sub>3</sub> ALSi <sub>3</sub> O <sub>10</sub> (F,OH) <sub>2</sub>		
	Fireclay (chemical composition consists of a high percentage of		
	silicon and aluminium oxides, and a low percentage of Sodium,		
	Potassium and Calcium oxides)		
	Feldspar (KAISi <sub>3</sub> O <sub>8</sub> -NaAISi <sub>3</sub> O <sub>8</sub> -CaAI <sub>2</sub> Si <sub>2</sub> O <sub>8</sub> )		
	Quartz / Silica(types of glass containing primarily silica in		
	amorphous form)		
	Vermiculite (Expands with the application of heat)		
	Fine Sand		
Rainfall in Basin Area	117.76 mm /year (not uniformly distributed through the basin		
	area)		
Average Temperature of Basin Area	1961-2001		
	January	May	
	18.98°C	32.55℃	

## 5. DWAREKESHWAR RIVER BASIN AND GEO HYDROLOGY

The rain drop possesses potential energy. According to Hackian (1960) concept and Chorley's (Strahler.A.N 1964) opinion, the surface runoff is an open system (Thornbury.D 2002). As an open system river gets input (in terms of energy and matter) from climatic system (Fig.2) and geomorphic system. The river flow is the reflection of kinetic energy. The landform configurations of river channel are the reflection of variation of kinetic energy of surface runoff. The sand and gravel are the natural and renewal resource but the formation time span of sand is quite long in terms of its withdrawal.

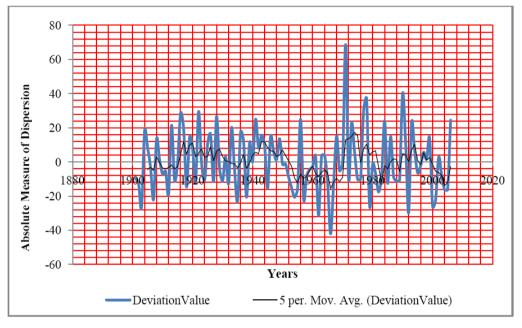


Figure 2.Rainfall in Dwarekeshwar basin area in last century

# 5.1. Stream Order of Dwarekeshwar River

This river covers upto 4<sup>th</sup> order (Strahler.A.N 1964) of stream and the tentative sedimentary delivery ratio (Table 2) is high in the zone of first order stream (Fig .3), but the bifurcation ratio is high in 3<sup>rd</sup> order stream zone (Fig 3, Table 2). That fact indicates high sediment delivery ratio in upper catchment but the sand and gravel deposition is high in mid catchment area.

The river Dwarekeshwar is the elongated basin (Table 3, Fig 3) and three stages of changes of its slope has observed (Fig 4). That fact reveals that the river Dwarekeshwar is fault guided river with series of lineaments.

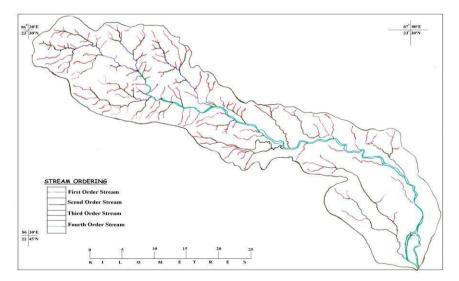


Figure3. Stream order of Dwarekeshwar river

#### Dwarekeshwar River Basin and Anthropogenic Intervention as Sand Mines

Stream Order	Number of	Sediment Delivery	Bi frication Ratio	Channel
	Stream	Ratio in %	Rb=Nu/N(u+1)	Characteristics
1 <sup>st</sup> Order	157	80	5.06	Highly Dissected
2 <sup>nd</sup> Order	31	30-70	3.87	Dissected
3 <sup>rd</sup> Order	08	10-30	8	Highly Dissected
4 <sup>th</sup> Order	01	10	Nominal	Flat

Table2. Stream Order an	d Recent Sediment Delive	ery Ratio of Dwarekeshwar River
-------------------------	--------------------------	---------------------------------

Source: Topographical Sheets (73 I/14, 14, 73E/3, 4) and field survey

The study area consists of rocks different geological era. This area is covered mainly by four geological units belonging to four geological era Archaean to Holocene (Mukherjee. P.K 1995). The archaean formation of the study area mostly composed by ancient gneiss and schist, commonly belonging to the Chotonagpur Gneiss or fundamental gneiss (Pascoe 1975). They are mostly igneous origin and those are highly metamorphosed continental blocks. It contains quartz, microcline, orthoclase, oligoclase, biotite, a little aptite and occasionally some green hornblende (Krishnan, M.S 1960). The greater portion of the surface is covered by laterite and alluvium. The lateritic gravel and calcareous stone are common in surface layer.

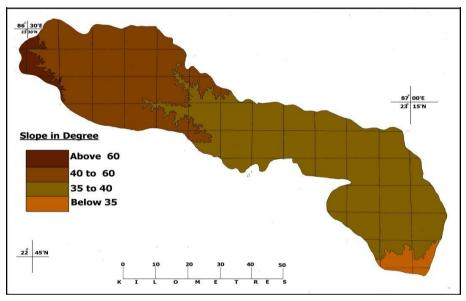


Figure4. Slope of Dwarekeshwar river basin area

Table3. Hydrological conditions of Dwarekeshwar river

Width of Basin	120m (on an average)
Length of River	200.2 km
Rainfall	117.2 mm/year
Area=(Width of basin X Length of River)	120m x 200200m= 24024000m <sup>2</sup>
Volume of Total Surface Runoff	0.0975 x 24024000m <sup>2</sup> =2342340m <sup>3</sup>
Water Flow of Basin area	1405404 cubic metre/year
Circular Ratio	1.79
$Rc=4\prod A/P^2(A=Area, P=Perimeter)$	
Elongated Ratio (Re)= $2\sqrt{A.N/Lb}$	0.00305
A= Area of basin sq km,Lb= Length of basin in km	

## 5.2. River Bed Sand Mining of Dwarekeshwar River:

The sand and gravel withdrawal from river bed is very common incident in India. Sand is a flow and natural and as well as renewable resource and very fine granular materials composed by the minerals (silica and quartz). The composition of sand is highly variable, depending on the parent materials but sand normally comes out in land river bed, and non tropical coastal setting. The sand particles range in diameter from 0.0625 mm to 2 millimeters (Negros 2016). An individual particle in this range size is termed as sand grain.

#### Dr. Malavika Sinha

Two types of stream sand mining are practiced here, namely dry pit and wet pit mining. Dry pit is nothing but a sand excavation method from seasonally dry stream bed and on the contrary the wet pit mining involves sand withdrawal from the perennial stream bed (Negros 2016).

Here, the main sand withdrawal sites are lies near the habitat zone (Table 4, Fig 5, 6) and also lies in the zones of smooth road connectivity. Here the river sand mining from active river bed is very common facts. During monsoon, the hydraulic excavators are intensively used for sand withdrawal.

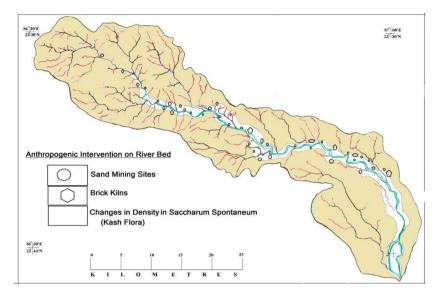


Figure 5. Sand mining sites of Dwarekeshwar river

Sl	Sand withdrawal sites		Brick Kiln Sites	
No	Block Names	Village Names with Jurisdiction List Number		
1	Chhatna	Jhikuria (27), Shushunia (89)		
2	Bankura I	Jogdallha (141), Patakala (138)	Jogdallaha (141)	
3	Bankura II	Ekteswar (Open pit mining) (118), Banki (56), Bhuj Sohar (60), Sendra (96)	Ekteswar, Bhadul (59)	
4	Onda	Nabajibanpur (228), Gamidya (192), Sahapur (111)	Gamidya (192)	
5	Bishnupur	Dihar (82), Joykrishnapur (87), Dharapati (58)	Joykrishnapur (58)	
6	Joypur	Hatia (26), Belia (78), Madhupur (93)	Belia (78)	
7	Indus	(Wet pit mining), Bhabapur		
8	Patrasayer	Dumni (104), Nandpur (115)	Dumni (104), Nandpur (115)	
9	Kotulpur	Chaudanga (63), Ranahal (06), Napukur (53)	Napukup (53), Chatra Krishnagar (42)	

Source: Field Survey, 2015 May (Covers only the Blocks of Bankura District)

# 6. CONCLUSION

(i) The Dwarekeshwar's sand bed is famous for riparian flora; Saccharum spontaneum / kans grass (a robust, perennial grass). This grass grows in sandy areas of dry river bed as well as on the river bank. This vegetation is very common phenomenon of the riverine sandy flood plain after immediate retreating of monsoonal floods (P. J 1964). This floral species covers the river bed in the month of each September to October. The intensive sand mining for construction purpose and for kiln hampered the annual growth of this grass (Fig 5, 6 & Table 5). Its extensive rhizome network of this floral species is very efficient binder of soils, and particularly useful for controlling and preventing soil erosion. Numerous medicinal uses have been described in the Philippines (Pancho and Obien, 1983), and young shoots are boiled and eaten with rice in Indonesia (Uphof, 1968). Kash is a key species in the evolution and development of cultivated sugarcane (S. officinarum), and remains a valuable breeding plants which is resistant to adverse climatic conditions (Anon., 1972). The decay in density of Saccharum spontaneum in river bed will leave impact on riparian bio diversity in near future

## Dwarekeshwar River Basin and Anthropogenic Intervention as Sand Mines

Name of Blocks	I	Jurisdiction List 1	number of Villages	· · · ·	
		Location Codes	Name of Villages	Jurisdiction List No.	Area (Hector)
Chhatna Block		02018600	Brajamohanpur	129	47.5
		02018700	Dhengakend	130	43.1
		02018800	Ghar Mora	131	98.2
		02019600	Dalpur	139	95.0
		02025400	Patjuri A Agaya	197	268.2
		02026100	Mahes Khapari	204	128.1
		02070800	Jagadalla	141	207.7
		02070000	Manushmura	133	97.5
		02070100	Dadhimukha	134	211.5
Bankura I		02070200	Aralbanshi	135	98.4
		02070500	Patakala	138	111.8
		02071000	Dabra	143	85.1
		02067600	Kaludihi	109	86.0
	-	02067700	Chhatar Dihi	110	119.6
		02077700	Bhuj Sohar	60	180.4
		02077200	Garerban	55	134.5
		02077300	Ekteswar	56	188.4
Bankura II		02077400	Sankarhati	57	83.4
		02078800	Kesekol	71	101.0
		02081300	Sendra	96	112.2
		02083500	Banki	118	55.7
		02077600	Bhadul	59	138.3
	District	02212800	Sahapur	111	100.5
		02213000	Bathan Tra	113	85.4
		02213100	Elyati	114	170.6
		02213400	Balatakri	117	126.6
Onda		02213500	Nischintipur	118	119.5
		02215300	Rasaira	136	150
		02220900	Gamidya	192	219
		02223400	Phulbaria	21	177.7
		02223500	Nabajibanpur	218	226.3
	-	02223600	Charuikunr	219	189.3
		02186400	Patalpur	8	48.1
		02193600	Penera	80	227.9
		02193700	Basantapur Dihar	81	231.3
		02193800 2194200	Bhatra	82 86	174.0 53.3
		02194300	Joykrishnapur	87	258.3
Bishnupur		02191200	Banamalipur	56	137.5
Bisiniapui		02191300	Paikpara	57	101.2
		02191400	Dharapati	58	273.7
		02191400	Paschim Nischinatapur	59	55.0
			1		
		02190600	Birra	50	126.2
	4	02190700	Benda	51	394.2
		02172300	Basantapur Buisbar	6 7	51.8 140.7
		02172400 02172800	Ruishar Hajipur	11	49.8
		02172800	Brojashol	24	205.5
Joypur		02174100	Mohishkhoar	24 23	74.3
- J.P.u.		02174300	Hetia	26	211.8
		02174800	Barasat	31	79.6
		02179400	Dhengartala	77	101.6
		02179500	Belia	78	521.8

**Table5.** Decay in density of Saccharun Spontaneum in river bed (2000 on words)

#### Dr. Malavika Sinha

	0.04.04.04.7			0.4.0
	02181000	Madhurpur	93	96.9
	02181300	Bhabanipur	96	75.7
	02181400	Parashe	97	93.1
	02255400	Ranahal	6	157.7
	02255400	Matherstapal	7	307.8
	02255500	Gaura	8	68.5
	02260200	Bhagalpur	55	224.3
KOTULPUR	02260800	Hati	61	199.9
	02260900	Malakarpota	62	102.6
	02261000	Chuadanga	63	67.7
	02261100	Madhuban	64	56.6
	02261500	Chhoapagla	68	58.9
	02261800	Malikpara	71	83.6
	02160000	Napukur	53	130.3
	02158900	Chatra Krishnanagar	42	540.9
	02137100	Nandpur	115	235.6
	02137200	Akhar Shal	116	224.2
	02137900	Kantour Bankati	123	220.3
	02136000	Dumni	104	250.6
	02139000	Dakshin Gobindapur	134	131.6
Determine	20138900	Chakkabir	133	131.6
Patrasayer	02141000	Rameswar Kunria	154	131.5
	02141300	Mukundapur	157	148.9
	02141200	Bandra Kanda	156	53.2
	02141400	Naricha	158	330.7
	02141500	Baghdahara	159	165.2
	02145300	Bangal Chak	37	117.3
	02145800	Pantrai	42	230.6
Induc	02145800	Tentulmuri	43	186.9
Indus	02152700	Betanal	111	666.6
	02152800	Kunjapur	112	331.4

Sources: Survey during 2015 September, (covers only Bankura District)

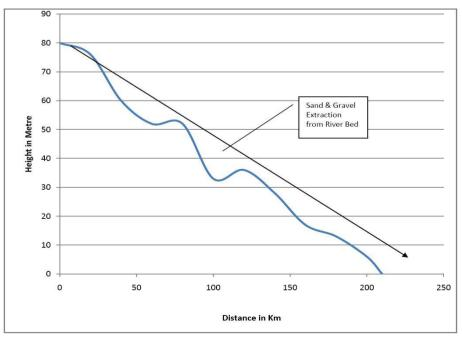


Figure6. Changing channel pattern by the anthropogenic intervention

#### Dwarekeshwar River Basin and Anthropogenic Intervention as Sand Mines

Excessive in stream sand mining lowers the stream bottom (Negros 2016) (Fig 6, 7 A and B). The depletion of channel floor may susceptible for bank erosion. The permanent lowering of channel bottom due to excessive sand withdrawal leads changes in estuary. There would be a probability to increase the areal extension of river mouth (Negros 2016). The indiscriminate and commercial sand withdrawal has just started in Dwarekeshwar river bed (last two decades) but in long time lag it would be changed bottom configuration of river. Now the incident of flash flood in its upper catchment (meeting point of Gandeshwari) and tidal and monsoonal flood near Gadiara, in Ghatal have increased in last two decades. Here the gradual changes bottom layer of river bed may be the hazardous fact in near future (Fig.7 A and B).

Drinking water collection by excavating the river bed (1 to 1.5 m depth) or by a pit from river bed is an ancient practiced. During scorching summer when the surface run off of river bed has dried up, people use to collect sub surface water by digging the channel bed. Now due to sub surface sand withdrawal by the wet pit technique (for sand and kilns), the subsurface water are not available bed during summer.

Turbidity of river water has increased day by day. The gradual and steady changes in turbidity level in river water lead impacts on adaptation behavior of aquatic small fish and invertebrates and also reduce the permeability of the bed material (Negros 2016).

Tenualosa ilisha (ilish, hilsa, hilsa herring or hilsa shad) is a species of fish in the herring family, and a popular food fish in South Asia (From Wikipedia, the free encyclopedia 2016). This Hilsa was available in upstream of river Dwarekeshwar up to 1980-85 during monsoon. It becomes impossible to imagine about Hilsa in the upper catchment of that river (Purulia District). The gradual changes in turbidity as a result of sand mining (Table 6) and removal sand of river bed have increased the intensity and frequency of flash flood. For that reason, the migratory routes as well as spawning grounds of Hilsa are disturbed, displaced or even destroyed.

Sometimes the sand withdrawal without proper estimation of quantity leads devastating impact. All unused sand sometimes dumps on that river bed. The excessive use of machine for excavation and also for transport leads to localized change in compactness in river bed and sometimes leakage of liquid fuel of transportation and excavation equipments pollutes the river bed (Negros 2016) Here tentatively 72 brick kiln has observed and those kiln collect water sand alluvium from river bed (without any approval of State authority).

Turbidity (NTU)	Depth (from the surface layer of water	Pre Monsoon	Post Monsoon
Nephelometer Turbidity Units	to 10 cm depth)		
1. Near Sati Ghat		65-73	183-192

 Table6. Level of Turbidity of Dwarekeshwar river water (2015-16 Pre and Post Monsoon)

The standard for drinking water is 0.5 NTU to 1.0 NTU (Centre 2016).

(iv) The intensive sand mining in upper catchment delivers more loose sediment in lower confluences. Localized alteration in riparian zone by that kind of anthropogenic intervention can leads impact on aquatic ecosystem and as well as river bank configuration.(Fig.6, 7 A and B).

RIPARIAN ZONE I. Stable Riparian Zone	RIPARIAN ZONE
	$\prod $
WATER TABLE	
	LOW FLOW CHANNEL

Channel with Sand Deposit and Stable Riparian Area (A)

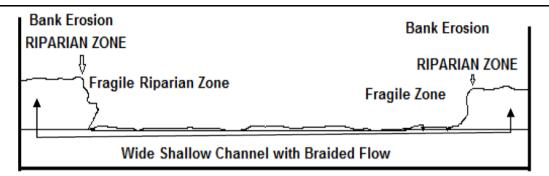


Figure7. Channel Bed after Removal of Sand and Fragile Riparian Area (B)

(v) Removal of sand (upto certain depth) from a few desecrated patches of river bed responsible for post monsoon water stagnation. But in time lag this water logged area has dried up. This dried depression area in Dwarekeshwar river bed gives a look like desertic bolson. This type of dried depression ground in river bed is the anthropogenic intervention of river morphology.

## REFERENCES

- [1] Anon. *The Wealth of India. Raw Materials.* Vol. IX. NewDelhi: CSIR Publications & Information Directorat, 1972.
- [2] Centre, Water Research. *National Secondary Drinking Water Standards*. 2016. http://www.water-research.net/index.php/standards/secondary-standards.
- [3] D, Thornbury W. Principles of Geomorphology. New Delhi: Wiley Eastern Limited, 2002.
- [4] E.H.Pasco. A Manual of Geology India and Burma. Vols. II, 3rd, Ed, Reprint. 1975.
- [5] From Wikipedia, the free encyclopedia. 2016. https://en.wikipedia.org/wiki/Ilish.
- [6] Grade.R. River Morphology. Sage Publication, 1996.
- [7] J, Pancho. "Seed sizes and production capacities in common weed species of the rice fields of the Philippines." *Pancho J, 1964. Seed sizes and production capacities in Philippines Journal of Weed Science* 12 (1964): 75-98.
- [8] J, Uphof. Dictionary of Economic Plants. New York: Cramer., 1968.
- [9] M.S, Krishnan. Geology of India and Burma. Madras: Higginbotham, 1960.
- [10] Miah, M. Shohidullah. "Climatic and anthropogenic factors changing spawning pattern and production zone of Hilsa fishery in the Bay of Bengal." *Climatic and anthropogenic factors changing spawning pattern and production zone of Hilsa fishery in the Bay of Bengal,M. Shohi Elsevier*, 2015: 109-115.
- [11] Negros, The Ojos. Impact of Sand Mining. 2016.
- [12] http://ponce.sdsu.edu/three\_issues\_sandminingfacts01.html.
- [13] P.K, Mukherjee. A Text Book of Geology. Calcutta: The WorldPress Private Limited, 1995.
- [14] S, Pancho J & Obien. Manual of Weeds of Tobacco Farms in the Philippines. Quezon City, Philippines. Pancho J, Obien S, 1983. Manual Quezon City, Philippines: New Mercury Printing Press., 1983.
- [15] Sinha. M, Dwarekeshwar river basin of West Bengal : A unique combination of flash flood zone, monsoonal flood zone & tidal zone, Indian Water Portal, 2008
- [16] Strahler.A.N. Handbook of Applied Hydrology. New York: Mc Graw Hill, 1964.

# **AUTHOR'S BIOGRAPHY**



**Dr. Malavika Sinha** is the Assistant Professor in Geography, Jogamaya Devi College, (Affiliation of the Calcutta University). She possess more than ten years teaching experience in UG Level. She did her PhD on the Geo environmental Studies from the Burdwan University, West Bengal. She has completed two UGC (ERO) sponsored projects (Geomorphology and Geo-archaeology).